REF: MRO-1-25 DATE: March 13, 2025

GENERAL INFORMATION

<u>Subject</u>

Request - Maumee River Overlay Review of Glass City

Metropark Campground

Location - 1821 Front Street

Owner & Applicant - The Metropolitan Park District of the Toledo Area

5100 West Central Avenue

Toledo, OH 43615

Engineer - Lewandowski Engineers

234 N Erie Street Toledo, OH 43604

Engineer - Red Wolf Engineering Solutions

P.O. Box 1308

Perrysburg, OH 43552

Site Description

Base Zoning - POS / Parks and Open Space

Overlay Zoning - Maumee Riverfront Overlay (MRO)

Area - ± 24.28 acres

Frontage - ±776' along Craig Bridge Street

±881' along Front Street

Existing Use - Undeveloped Land Proposed Use - Urban Camping

Area Description

North - Maumee River / -MRO
South - Tribute Park / IL & CO

East - Interstate and Harbor / IG -MRO

West - Museum, Glass City Metropark / CR & POS -MRO

Parcel History

Z-158-81 - Proposed Zone Change for East Toledo Parks (PC

approved 07/21/1981, Ord. 591-81 passed

07/16/1981).

GENERAL INFORMATION (cont'd)

Parcel History (cont'd)

M-13-83	-	Review of Master Plan for the East Toledo Safety Center at the Intersection of Dearborn & Front (PC approved 10/20/1983, Ord. 924-83 passed 11/2/1983)
SUP-169-83	-	Special Use Permit for the East Toledo Safety Center near the intersection of Dearborn & Front (PC approved 10/20/1983, Ord. 925-83 passed 11/2/1983, repealed by Ord. 314-84)
M-2-05	-	Marina District Urban Renewal Plan (PC approved 04/25/2007).
M-8-06	-	Marina District Overlay Zoning District
Z-8013-06	-	Zone Change from IG, IL, CR, and POS to CR at 957-1821 Front Street (PC approved 10/12/2006, CC Z&P approved 11/15/2006, Ord. 807-06 passed 11/28/2006).
M-15-13	-	Correction to Marina District Overlay boundary originally approved via Ord. 93-10 (Ord. 568-13 passed 12/10/2013).
Z-11002-18	-	Zone Change from CR Regional Commercial and IG General Industrial to POS Parks and Open Space at 0 Riverside Drive (PC approved 01/10/2019, CC approved 02/13/2019, Ord. 89-19 passed 02/19/2019).
MDO-1-21	-	Marina District Overlay review of expansion of the Glass City Metropark at Front Street and Marina Drive (Marina District ARC approved 04/06/2021).
MRO-1-21	-	Maumee River Overlay review of expansion of the Glass City Metropark at Front Street and Marina Drive (PC approved 04/08/2021).
MDO-3-18	-	Marina District Overlay review of right of way vacation (ARC approved 10/02/2018).

GENERAL INFORMATION (cont'd)

Parcel History (cont'd)		
Z-2005-21	-	Zone Change from CR, IL, and POS to POS at Front Street and Marina Drive (PC approved 04/08/2021, CC moved forward w/o recommendation 05/12/2021, Ord. 292-21 passed 05/25/2021).
MDO-3-22	-	Marina District Overlay Review of Glass City Metropark Campground located at 1821 Front Street (Marina District ARC approved 02/13/2023).
MRO-3-22	-	Maumee River Overlay Review of Glass City Metropark Campground located at 1821 Front Street (PC approved 02/09/2023).
SUP-12006-22	-	Amendment to Special Use Permit, originally granted by Ord. 90-19 and Ord. 293-21, for Glass City Metropark Campground located at 1821 Front Street (PC approved 2/9/23; CC approved 03/21/23, Ord. 155-23; expired 03/21/24).
M-7-23	-	Text Amendment eliminating TMC§1108.0800 Marina District Overlay (P.C. approved 3/14/24; CC approved 4/24/24, Ord. 198-24)
SUP25-0003	-	Amendment to Special Use Permit, originally granted by Ord. 90-19 and Ord. 293-21, for Glass City Metropark Campground located at 1821 Front Street (Companion Case)

Applicable Plans & Regulations

- Toledo Municipal Code (TMC), Part Eleven: Planning and Zoning Code
- Forward Toledo Comprehensive Land Use Plan
- Maumee Riverfront Plan
- Connecting the Pieces Plan

STAFF ANALYSIS

The request is a Maumee Riverfront Overlay District (MRO) review of the Glass City Metropark Campground at 1821 Front Street. Previously, the applicant has applied for and received approval for the development of the Glass City Metropark. The proposed campground will be at the northernmost end of the park. This ±24.28 acre site is zoned POS (Parks and Open Space) and will feature twenty (20) campsites of various sizes and amenities available to rent. Surrounding land uses include the Maumee River to the north, Tribute Park to the south, I-280 to the east, and the National Museum of the Great Lakes to the west.

STAFF ANALYSIS (cont'd)

The applicant has applied for companion case SUP25-0003, an amendment of a Special Use Permit, originally granted by Ord. 90-19 and Ord. 293-21, for Glass City Metropark Campground at 1821 Front Street. This is the third phase of the Metropark's development.

The MRO was enacted in the 1970s as redevelopment interests increased along the Maumee River. The overlay attempts to balance development while maximizing recreational and residential opportunities along a significant citywide asset. The overlay recommends the arrangement of land uses into three subcategories along the River and established a review for any redevelopment. This site is predominantly located within the Near Downtown Subdistrict which is intended to promote commercial uses and high-intensity residential development, while also permitting parks, recreational facilities, and providing public access. Developments shall be designed to establish an open character with respect to views of the river. Pedestrian connectivity shall form a convenient, landscaped network to extensive areas of shoreline. It is further intended that adverse visual influences be prohibited or minimized, to preserve and enhance the views of the Maumee River.

Connecting the Pieces Plan

The Connecting the Pieces Plan recommends a significant portion of the site for public enjoyment. The campsite will be available for both residents and tourists to rent. It will have adequate pedestrian connectivity to the larger Glass City Metropark campus, and a bike path exists on the perimeter of the campground. This multi-use path connects to existing bicycle infrastructure to the north along the Craig Street Bridge, and to International Park to the south. The height and bulk of the proposed comfort station and cabins are setback from the Maumee River, and the height and bulk of these structures will not have a negative impact on riverside views. The proposed development is consistent with the goals and intent of the Maumee Riverfront Overlay District.

Forward Toledo Comprehensive Land Use Plan

The Forward Toledo Comprehensive Land Use Plan targets this site for Park Land and Water Belt land use designations. Designations in the plan have three components which must be evaluated for compatibility: physical design, land uses, and geographic characteristics.

The Park Land land use designation provides space for parks, gathering spaces, recreation areas, open spaces, and nature conservation areas for public use. Land uses within this designation provide public benefit and enjoyment without payment, membership, or other form of exclusivity. The proposed campground expands the park into an underutilized lot and compliments nearby land uses; however, the campground amenities are exclusive to those who pay for a campsite.

The Water Belt land use designation recognizes, promotes, and optimizes a mix of residential, commercial, industrial, and public land uses along major bodies of water, while emphasizing the development's connection to the water through shared public access. The proposed campground is sensitive to its proximity to the water by providing amenities which emphasize river views; however, these water views are not publicly accessible. They are exclusive to those who pay for a campsite.

STAFF ANALYSIS (cont'd)

Forward Toledo Comprehensive Land Use Plan (cont'd)

The version of this campsite which was approved in 2023 did not include a fence blocking public access. According to the applicant, a fence was added at the request of the Toledo Police Department and the Metroparks Rangers after some disturbances occurred in the wider Glass City Metropark. Staff understands the applicant's security concerns and admits the fence could help protect the campground patron's belongings. However, staff also believes the path, shelter, and swing benches along the river could and should be publicly accessible, benefiting all Glass City Metropark visitors. Staff suggested adding additional fencing which would encircle the campground completely, allowing access to the proposed riverfront amenities via additional path connections around the fenced-in campgrounds. However, this solution is purportedly cost-prohibitive. Thus the proposed campground lies at an impasse between being compatible – due to the wider Metropark's activation of underutilized waterfront land – and incompatible – due to the exclusivity of this third phase of development – with the Forward Toledo Plan.

STAFF RECOMMENDATION

The staff recommends that the Toledo City Plan Commission approve of MRO-1-25, a Maumee River Overlay Review of Glass City Metropark Campground at 1821 Front Street for the following reason:

1. The proposed development conforms to the goals of the Maumee Riverfront Overlay District, as presented in the 1981 Maumee Riverfront Plan and the Toledo Municipal Code as outlined in TMC 1103.0400 and TMC 1111.1400.

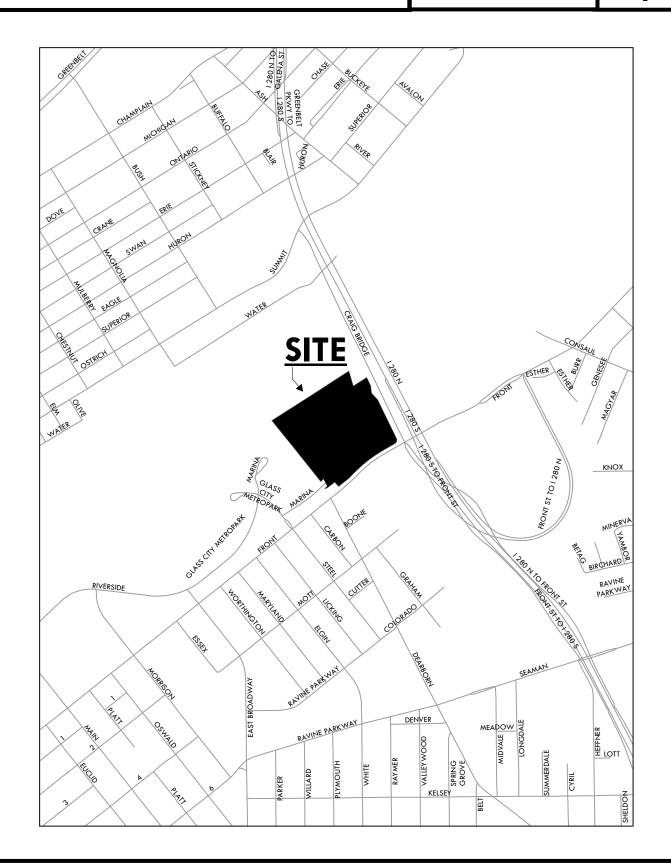
MAUMEE RIVER OVERLAY REVIEW TOLEDO PLAN COMMISSION

REF: MRO-1-25 DATE: March 13, 2025 TIME: 2:00 P.M.

AS Six (6) sketches follow

GENERAL LOCATION

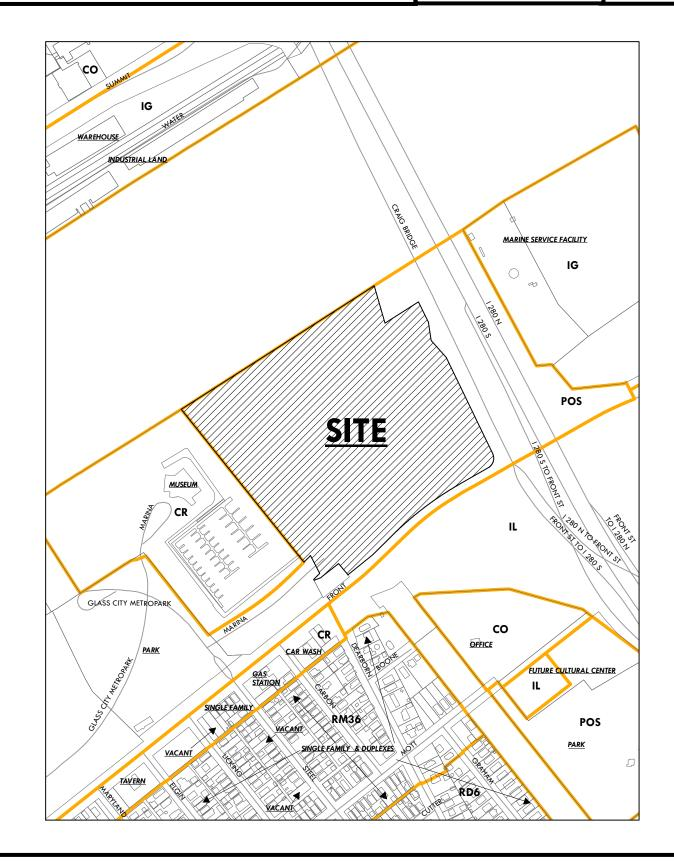
MRO-1-25 ID 27 N 1



ZONING & LAND USE

MRO-1-25 ID 27

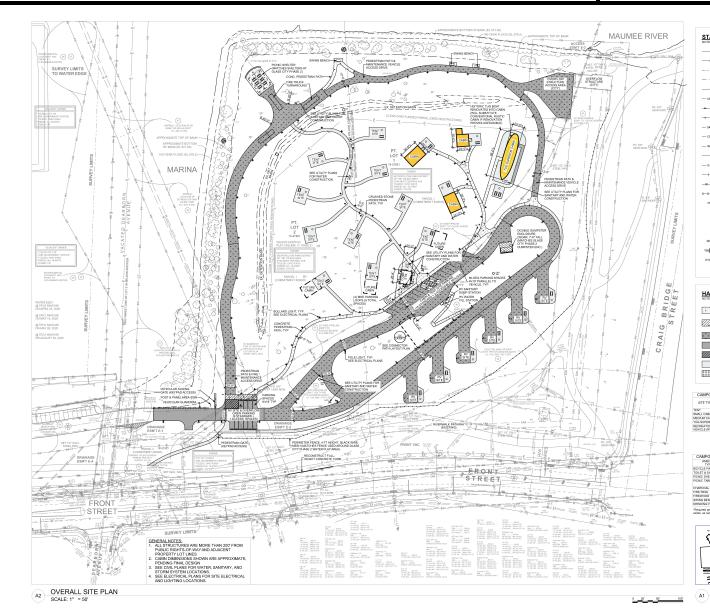




SITE PLAN

MRO-1-25 ID 27



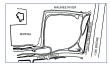






SITE TYPE	QTY	PERSONS PER SITE	PERSONS AT ONE TIME (PAGT)	PARKING SPACES PER SITE	PARKING SPACES
TENT	10	5	50	- 1	10
SMALL CABIN	- 1	4	- 4	- 1	- 1
MEDIUM CABIN	2	- 6	12	2	- 4
TUG SUPERIOR	- 1	12	12	3	3
RECREATIONAL VEHICLE (RV)	6	-6	36	-1	- 6
	20		114		24 + 3 6 D 6
					+ 1 EXTRA

AMENITY TYPE	OR RECOMMENDED*	PROVIDED
BICYCLE PARKING	1 PER 10 VEHICLE PARKING = 2.6	8 SPACES
TOILET & SHOWER	1 PER 35 PAOT = 3.2	4
PICNIC SHELTER	N/A	- 1
PICNIC TABLE	1 PER CAMPSITE = 19	19 AT SITES + 6 AT SHELTER
CHARCOAL GRILL	NOT REQUIRED	1 AT SHELTER
FIRE RING	1 PER CAMPSITE = 20	20 AT SITES
FIREWOOD VENDING	N/A	31 LOCKERS
SWING BENCH	N/A	3
DRINKING FOUNTAIN	1 PER COMFORT STATION	- 1







METROPARKS TOLEDO







PROJECT TITLE Glass City Metropark Urban Campground

SPECIAL USE PERMIT AMENDMENT



SHEET TITLE OVERALL SITE PLAN

SHEET NO.

LA101

PLANTING PLAN

MRO-1-25 ID 27













PROJECT TITLE
Glass City Metropark
Urban Campground
SPECIAL USE
PERMIT
AMENDMENT

1821 Front Street Toledo, OH 43605

1.24.2005 S.U.P. AMENDMENT.

SHEET TITLE
OVERALL
PLANTING PLAN

SHEET NO.

LP101

PRINTED: 1/24/200

PICNIC SHELTER

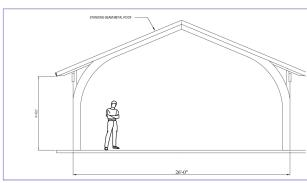
MRO-1-25 ID 27

N

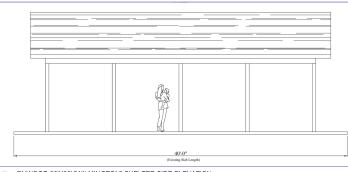
NOTE: DRAWINGS FROM MANUFACTURER, FOR GENERAL REFERENCE ONLY



E1 "WILMINGTON" OPEN-AIR SHELTER REPRESENTATIVE PHOTO



C1 ENWOOD 30'X36' "WILMINGTON" SHELTER END ELEVATION NOT TO SCALE



A1 ENWOOD 30'X36' "WILMINGTON" SHELTER SIDE ELEVATION NOT TO SCALE







License #LA.1601373 Expiration Date 12/31/202



PROJECT TITI

Glass City Metropark Urban Campground SPECIAL USE PERMIT AMENDMENT

821 Front Street

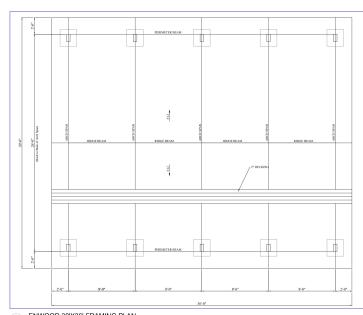
Toledo, OH 43605		
01.24.2025	S.U.P. AMENDMENT	

PICNIC SHELTER DETAILS

SHEET NO.

LA504

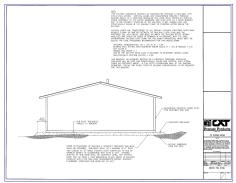
PRINTED: 1/24/2025



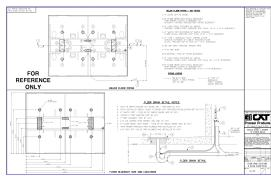
A5 ENWOOD 30'X36' FRAMING PLAN SCALE: 1' = 11-0'

MRO-1-25 ID 27

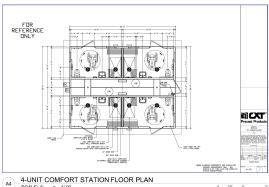
NOTE: COMFORT STATION
DRAWINGS FROM MANUFACTURER, FOR GENERAL REFERENCE ONLY



4-UNIT COMFORT STATION PAD DETAIL NOT TO SCALE




4-UNIT COMFORT STATION UTILITY PIPING

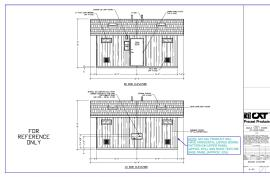


FOR REFERENCE ONLY

4-UNIT COMFORT STATION INTERIOR ELEVATIONS



4-UNIT COMFORT STATION FRONT & REAR ELEVATIONS



4-UNIT COMFORT STATION SIDE ELEVATIONS

NOT TO SCALE



METROPARKS TOLEDO







Glass City Metropark Urban Campground SPECIAL USE PERMIT AMENDMENT

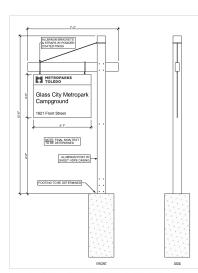
1821 Front Street

Toledo, OH 43605		
01.24.2025	S.U.P. AMENDMENT	

SHEET TITLE COMFORT STATION DETAILS

SHEET NO.

LA503



AREA IDENTIFICATION SIGN ELEVATIONS